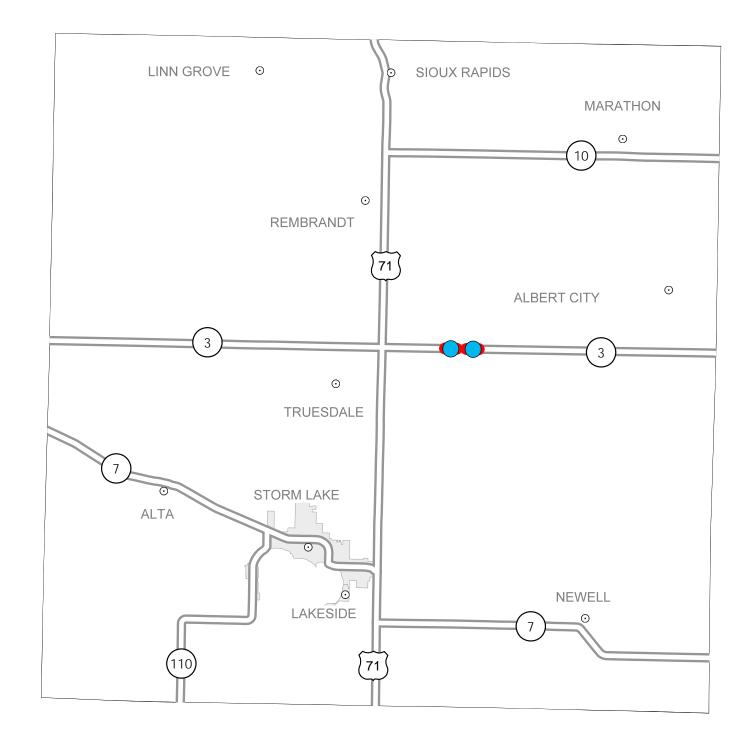

### District 3 2017-2021 Iowa Highway Program Buena Vista County

(as approved by the Iowa Transportation Commission June 14, 2016)



STATE HIGHWAY MAP Prepared by

In Cooperation With United States Department of Transportation



Tony Lazarowicz District 3 Engineer 2800 Gordon Drive P.O. Box 987 Sioux City, Iowa 51102 712-276-1451 tony.lazarowicz@iowadot.us



### Notes:

• Does not include minor right of way, erosion control, patching, bridge washing or other minor projects.

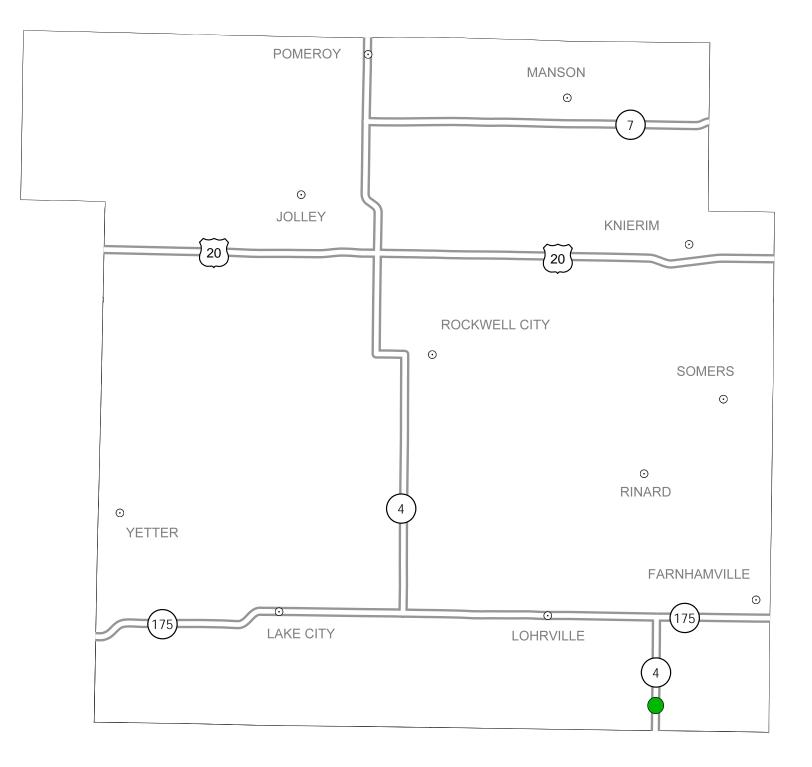
• Only the 2017 year of multiyear projects are shown.

• Most safety and noninterstate pavement resurfacing projects are identified for only the first year. Therefore, few projects of that type are shown for years 2018 through 2021.

- Map is subject to change and is not to scale.
- For more information, see

### District 3 2017-2021 Iowa Highway Program Calhoun County

(as approved by the Iowa Transportation Commission June 14, 2016)



STATE HIGHWAY MAP Prepared by

In Cooperation With United States Department of Transportation

Structure		Highway
•	2017	_
$\bigcirc$	2018	
	2019	
$\bigcirc$	2020	
	2021	



Tony Lazarowicz District 3 Engineer 2800 Gordon Drive P.O. Box 987 Sioux City, Iowa 51102 712-276-1451 tony.lazarowicz@iowadot.us



### Notes:

• Does not include minor right of way, erosion control, patching, bridge washing or other minor projects.

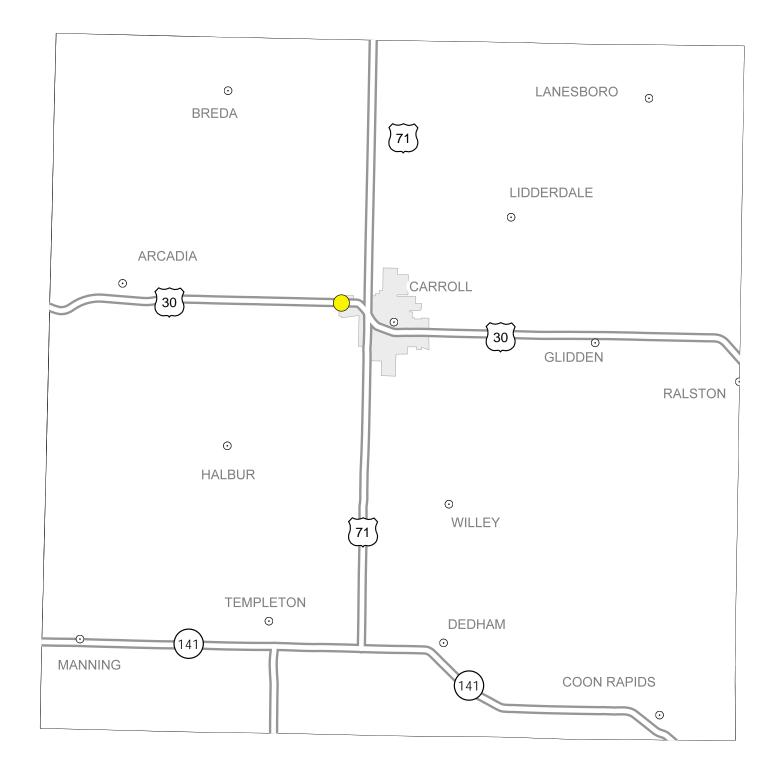
• Only the 2017 year of multiyear projects are shown.

• Most safety and noninterstate pavement resurfacing projects are identified for only the first year. Therefore, few projects of that type are shown for years 2018 through 2021.

- Map is subject to change and is not to scale.
- For more information, see


### District 3 2017-2021 Iowa Highway Program Carroll County

(as approved by the Iowa Transportation Commission June 14, 2016)



STATE HIGHWAY MAP Prepared by

In Cooperation With United States Department of Transportation



Tony Lazarowicz District 3 Engineer 2800 Gordon Drive P.O. Box 987 Sioux City, Iowa 51102 712-276-1451 tony.lazarowicz@iowadot.us



### Notes:

• Does not include minor right of way, erosion control, patching, bridge washing or other minor projects.

• Only the 2017 year of multiyear projects are shown.

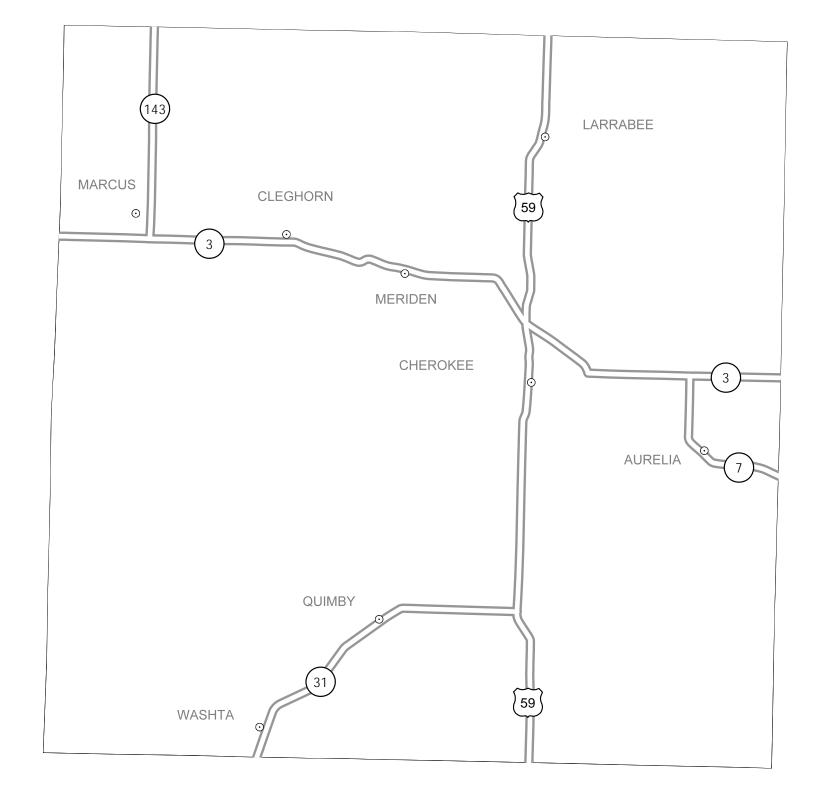
• Most safety and noninterstate pavement resurfacing projects are identified for only the first year. Therefore, few projects of that type are shown for years 2018 through 2021.

• Map is subject to change and is not to scale.

• For more information, see


### District 3 2017-2021 Iowa Highway Program Cherokee County

(as approved by the Iowa Transportation Commission June 14, 2016)



STATE HIGHWAY MAP Prepared by

In Cooperation With United States Department of Transportation



Tony Lazarowicz District 3 Engineer 2800 Gordon Drive P.O. Box 987 Sioux City, Iowa 51102 712-276-1451 tony.lazarowicz@iowadot.us



### Notes:

• Does not include minor right of way, erosion control, patching, bridge washing or other minor projects.

• Only the 2017 year of multiyear projects are shown.

• Most safety and noninterstate pavement resurfacing projects are identified for only the first year. Therefore, few projects of that type are shown for years 2018 through 2021.

- Map is subject to change and is not to scale.
- For more information, see

## District 3 2017-2021 Iowa Highway Program Clay County

(as approved by the Iowa Transportation Commission June 14, 2016)



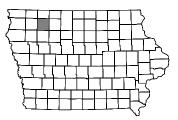
STATE HIGHWAY MAP Prepared by

In Cooperation With United States Department of Transportation

Structure		Highway
•	2017	_
$\bigcirc$	2018	
	2019	
$\bigcirc$	2020	
	2021	



Tony Lazarowicz District 3 Engineer 2800 Gordon Drive P.O. Box 987 Sioux City, Iowa 51102 712-276-1451 tony.lazarowicz@iowadot.us



### Notes:

• Does not include minor right of way, erosion control, patching, bridge washing or other minor projects.

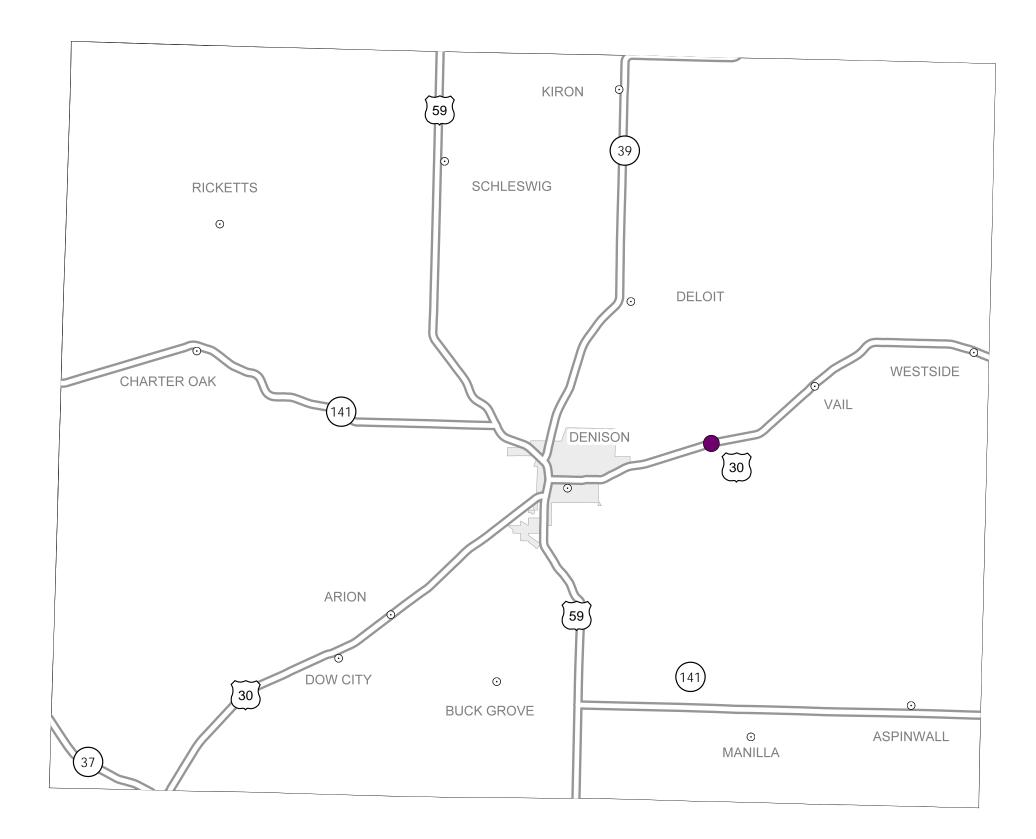
• Only the 2017 year of multiyear projects are shown.

• Most safety and noninterstate pavement resurfacing projects are identified for only the first year. Therefore, few projects of that type are shown for years 2018 through 2021.

- Map is subject to change and is not to scale.
- For more information, see

### District 3 2017-2021 Iowa Highway Program Crawford County

(as approved by the Iowa Transportation Commission June 14, 2016)



STATE HIGHWAY MAP Prepared by

In Cooperation With United States Department of Transportation

Structure		Highway
•	2017	_
$\bigcirc$	2018	
	2019	
$\bigcirc$	2020	
٠	2021	



Tony Lazarowicz District 3 Engineer 2800 Gordon Drive P.O. Box 987 Sioux City, Iowa 51102 712-276-1451 tony.lazarowicz@iowadot.us



### Notes:

• Does not include minor right of way, erosion control, patching, bridge washing or other minor projects.

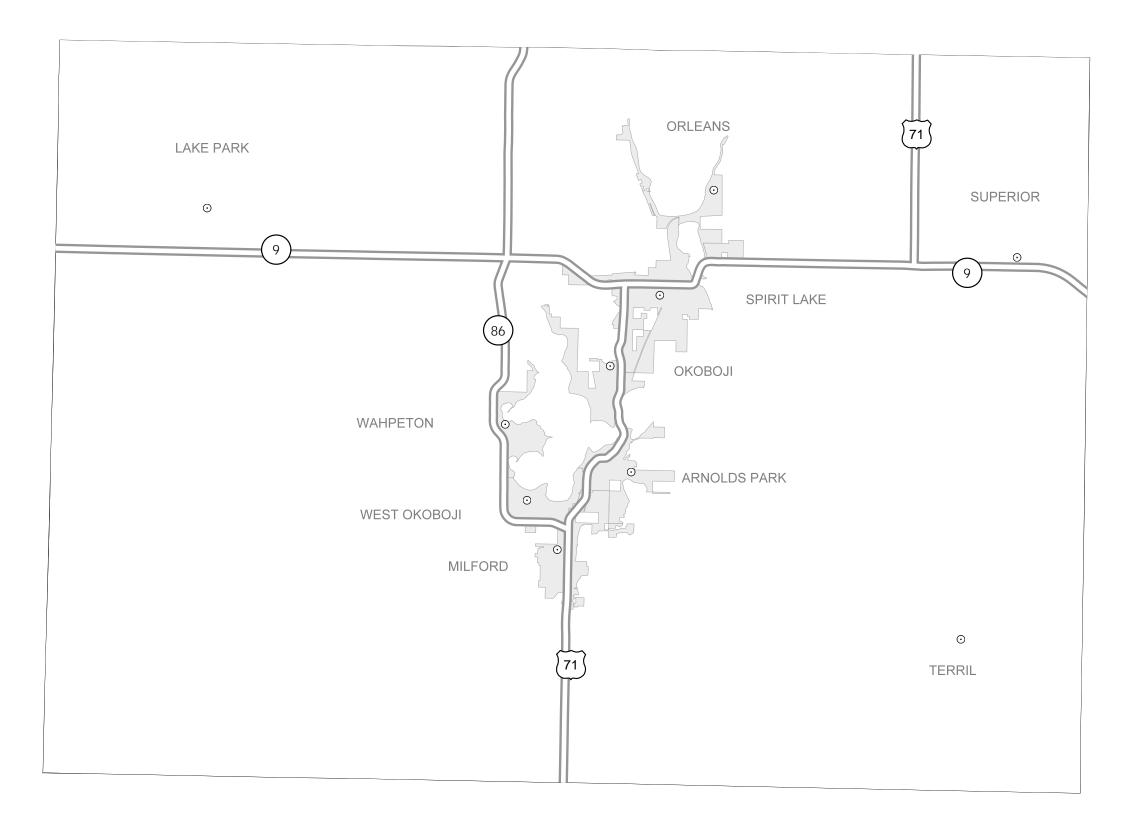
• Only the 2017 year of multiyear projects are shown.

• Most safety and noninterstate pavement resurfacing projects are identified for only the first year. Therefore, few projects of that type are shown for years 2018 through 2021.

- Map is subject to change and is not to scale.
- For more information, see

## District 3 2017-2021 Iowa Highway Program Dickinson County

(as approved by the Iowa Transportation Commission June 14, 2016)



STATE HIGHWAY MAP Prepared by

In Cooperation With United States Department of Transportation

Structure		Highway
•	2017	_
$\bigcirc$	2018	
	2019	
$\bigcirc$	2020	
	2021	
	NI	



Tony Lazarowicz District 3 Engineer 2800 Gordon Drive P.O. Box 987 Sioux City, Iowa 51102 712-276-1451 tony.lazarowicz@iowadot.us



### Notes:

• Does not include minor right of way, erosion control, patching, bridge washing or other minor projects.

• Only the 2017 year of multiyear projects are shown.

• Most safety and noninterstate pavement resurfacing projects are identified for only the first year. Therefore, few projects of that type are shown for years 2018 through 2021.

- Map is subject to change and is not to scale.
- For more information, see

## District 3 2017-2021 Iowa Highway Program Emmet County

(as approved by the Iowa Transportation Commission June 14, 2016)



STATE HIGHWAY MAP Prepared by

In Cooperation With United States Department of Transportation

Structure		Highway
•	2017	_
$\bigcirc$	2018	
	2019	
$\bigcirc$	2020	
	2021	



Tony Lazarowicz District 3 Engineer 2800 Gordon Drive P.O. Box 987 Sioux City, Iowa 51102 712-276-1451 tony.lazarowicz@iowadot.us



### Notes:

• Does not include minor right of way, erosion control, patching, bridge washing or other minor projects.

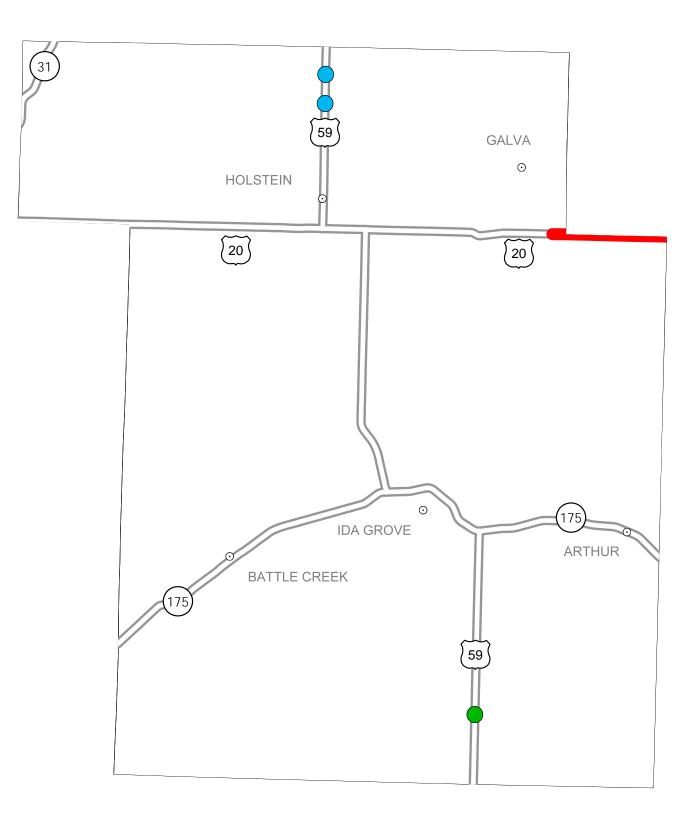
• Only the 2017 year of multiyear projects are shown.

• Most safety and noninterstate pavement resurfacing projects are identified for only the first year. Therefore, few projects of that type are shown for years 2018 through 2021.

- Map is subject to change and is not to scale.
- For more information, see

## District 3 2017-2021 Iowa Highway Program Ida County

(as approved by the Iowa Transportation Commission June 14, 2016)



STATE HIGHWAY MAP Prepared by

In Cooperation With United States Department of Transportation

Structure		Highway
•	2017	_
$\bigcirc$	2018	
	2019	
$\bigcirc$	2020	
	2021	



Tony Lazarowicz District 3 Engineer 2800 Gordon Drive P.O. Box 987 Sioux City, Iowa 51102 712-276-1451 tony.lazarowicz@iowadot.us



### Notes:

• Does not include minor right of way, erosion control, patching, bridge washing or other minor projects.

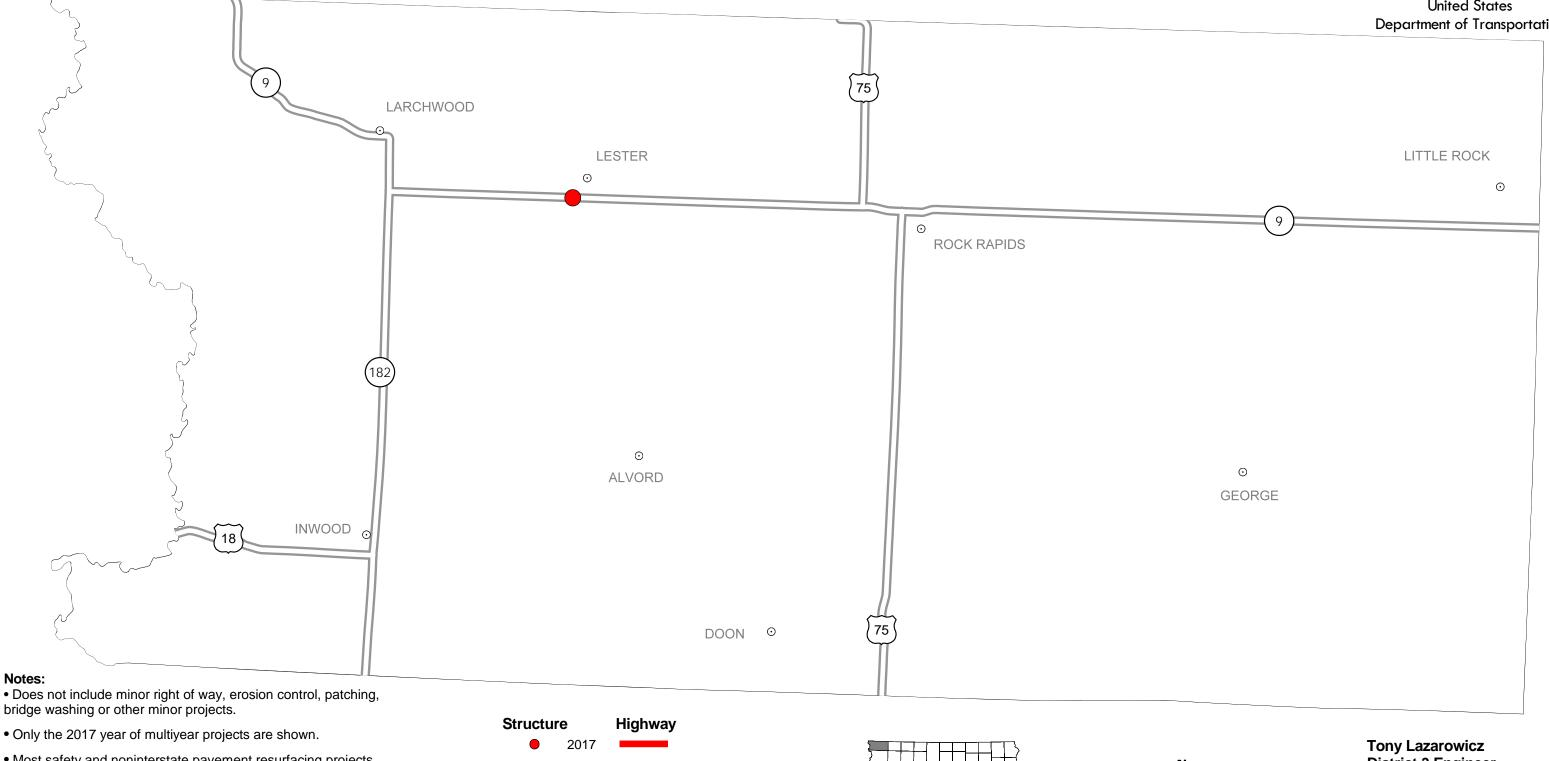
• Only the 2017 year of multiyear projects are shown.

• Most safety and noninterstate pavement resurfacing projects are identified for only the first year. Therefore, few projects of that type are shown for years 2018 through 2021.

- Map is subject to change and is not to scale.
- For more information, see

# District 3 2017-2021 Iowa Highway Program Lyon County

(as approved by the Iowa Transportation Commission June 14, 2016)




• Only the 2017 year of multiyear projects are shown.

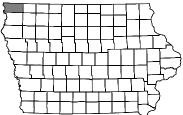
• Most safety and noninterstate pavement resurfacing projects are identified for only the first year. Therefore, few projects of that type are shown for years 2018 through 2021.

• Map is subject to change and is not to scale.

• For more information, see

iowadot.gov/program\_management/five\_year.html.





STATE HIGHWAY MAP Prepared by

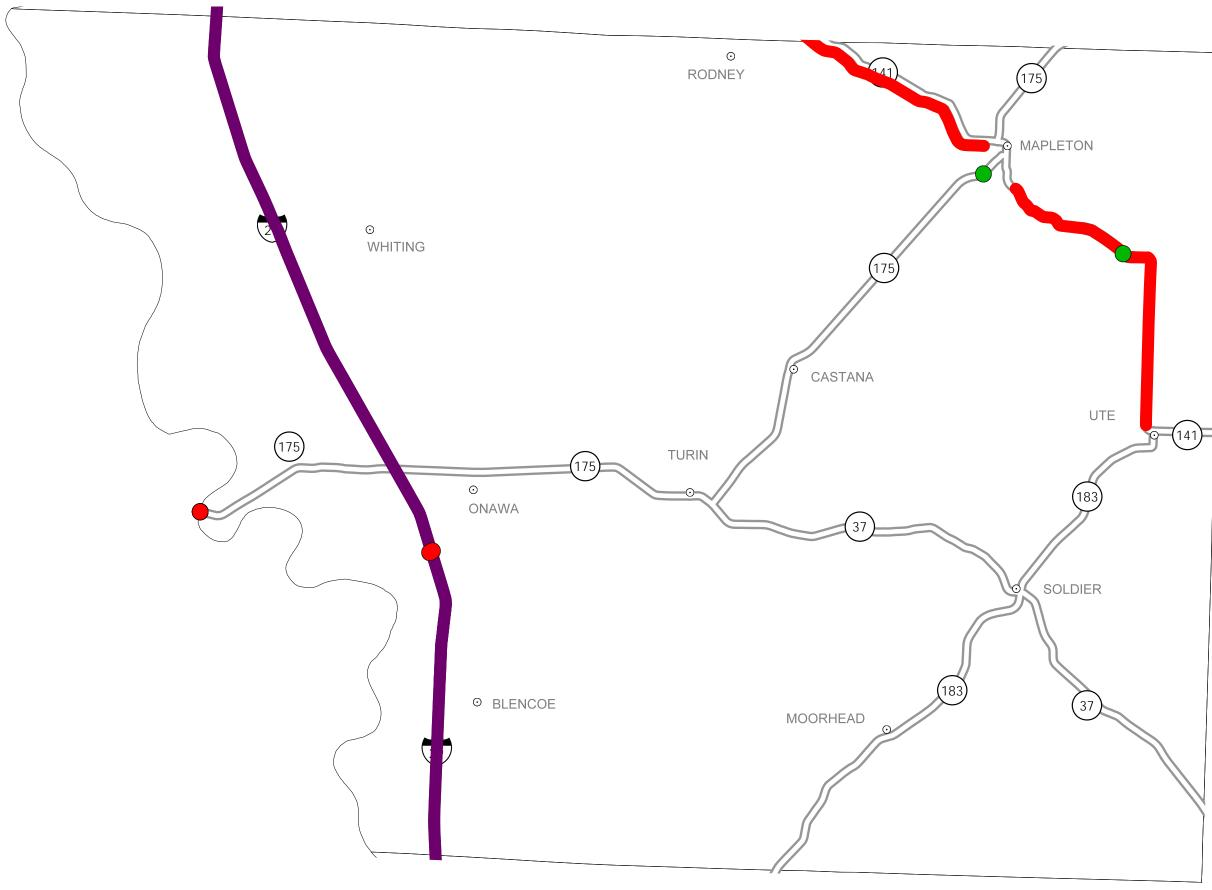
### In Cooperation With United States Department of Transportation



District 3 Engineer 2800 Gordon Drive P.O. Box 987 Sioux City, Iowa 51102 712-276-1451 tony.lazarowicz@iowadot.us

## District 3 2017-2021 Iowa Highway Program Monona County

(as approved by the Iowa Transportation Commission June 14, 2016)



O W A STATE HIGHWAY MAP Prepared by

In Cooperation With United States Department of Transportation

Structure		Highway
•	2017	_
ightarrow	2018	
•	2019	
$\bigcirc$	2020	
	2021	



Tony Lazarowicz District 3 Engineer 2800 Gordon Drive P.O. Box 987 Sioux City, Iowa 51102 712-276-1451 tony.lazarowicz@iowadot.us



### Notes:

• Does not include minor right of way, erosion control, patching, bridge washing or other minor projects.

• Only the 2017 year of multiyear projects are shown.

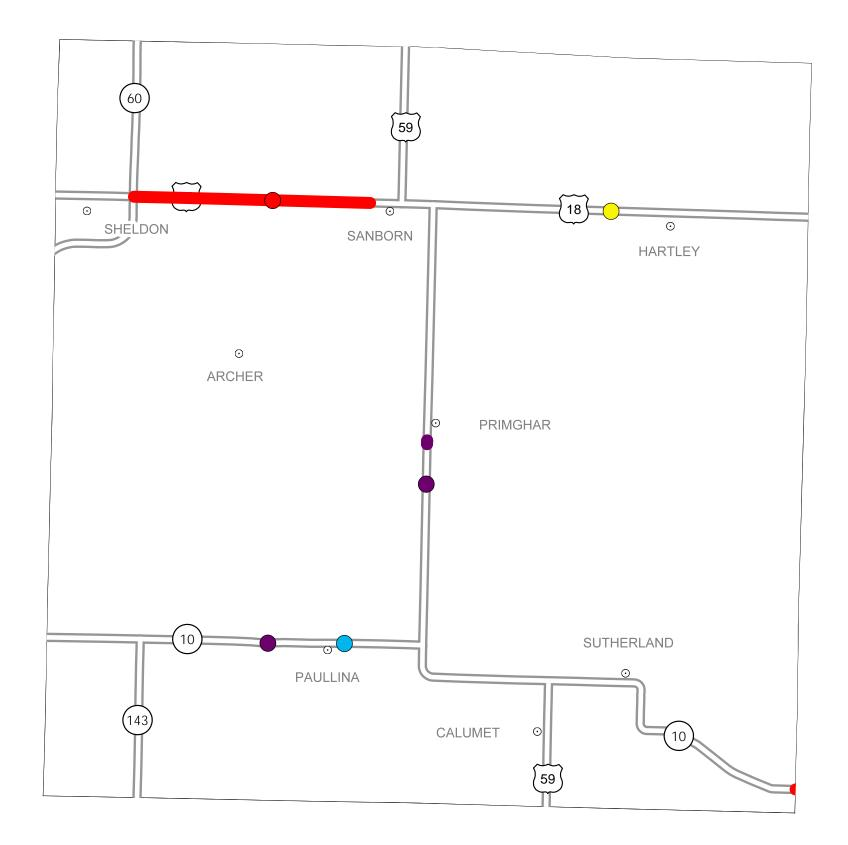
• Most safety and noninterstate pavement resurfacing projects are identified for only the first year. Therefore, few projects of that type are shown for years 2018 through 2021.

• Map is subject to change and is not to scale.

• For more information, see

### District 3 2017-2021 Iowa Highway Program O'Brien County

(as approved by the Iowa Transportation Commission June 14, 2016)



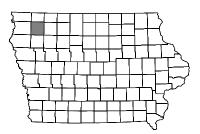
STATE HIGHWAY MAP Prepared by

In Cooperation With United States Department of Transportation

Structure		Highway
•	2017	_
$\bigcirc$	2018	
ightarrow	2019	
$\bigcirc$	2020	
	2021	



Tony Lazarowicz District 3 Engineer 2800 Gordon Drive P.O. Box 987 Sioux City, Iowa 51102 712-276-1451 tony.lazarowicz@iowadot.us



### Notes:

• Does not include minor right of way, erosion control, patching, bridge washing or other minor projects.

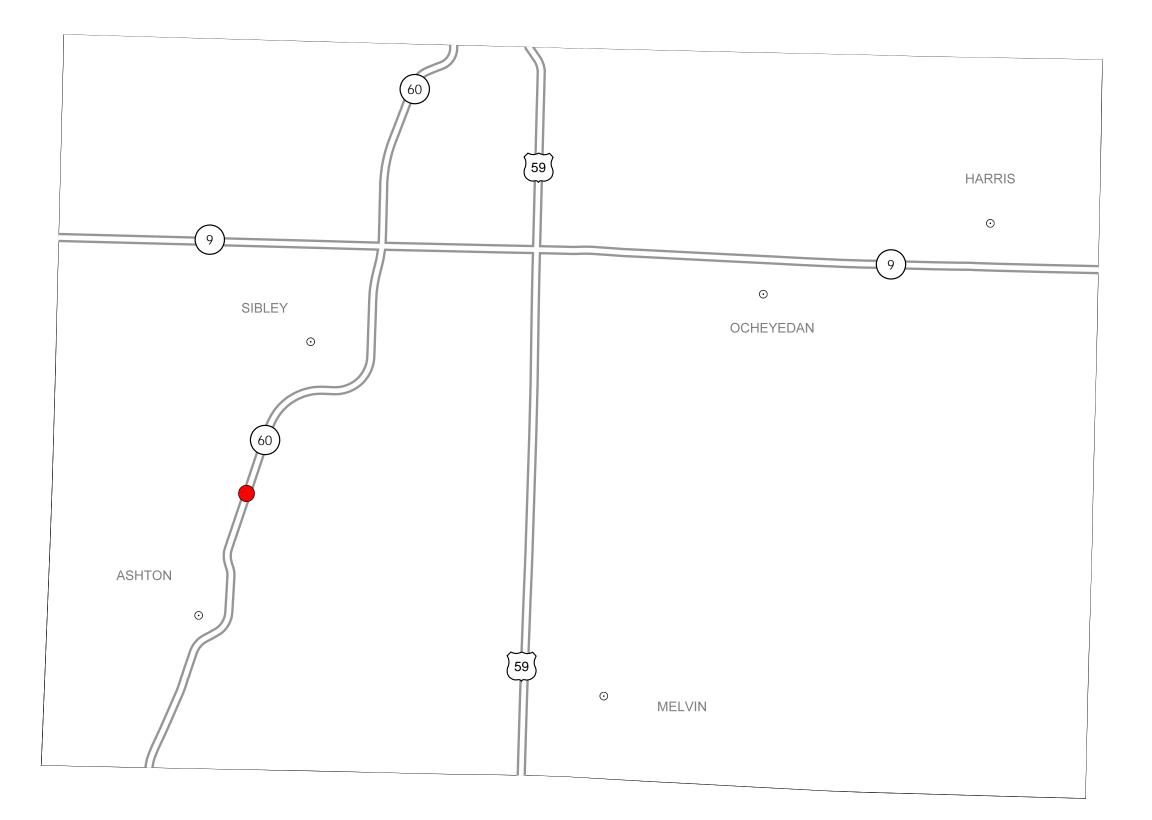
• Only the 2017 year of multiyear projects are shown.

• Most safety and noninterstate pavement resurfacing projects are identified for only the first year. Therefore, few projects of that type are shown for years 2018 through 2021.

- Map is subject to change and is not to scale.
- For more information, see

## District 3 2017-2021 Iowa Highway Program Osceola County

(as approved by the Iowa Transportation Commission June 14, 2016)



STATE HIGHWAY MAP Prepared by

In Cooperation With United States Department of Transportation

Structure		Highway
•	2017	_
$\bigcirc$	2018	
	2019	
$\bigcirc$	2020	
	2021	



Tony Lazarowicz District 3 Engineer 2800 Gordon Drive P.O. Box 987 Sioux City, Iowa 51102 712-276-1451 tony.lazarowicz@iowadot.us



### Notes:

• Does not include minor right of way, erosion control, patching, bridge washing or other minor projects.

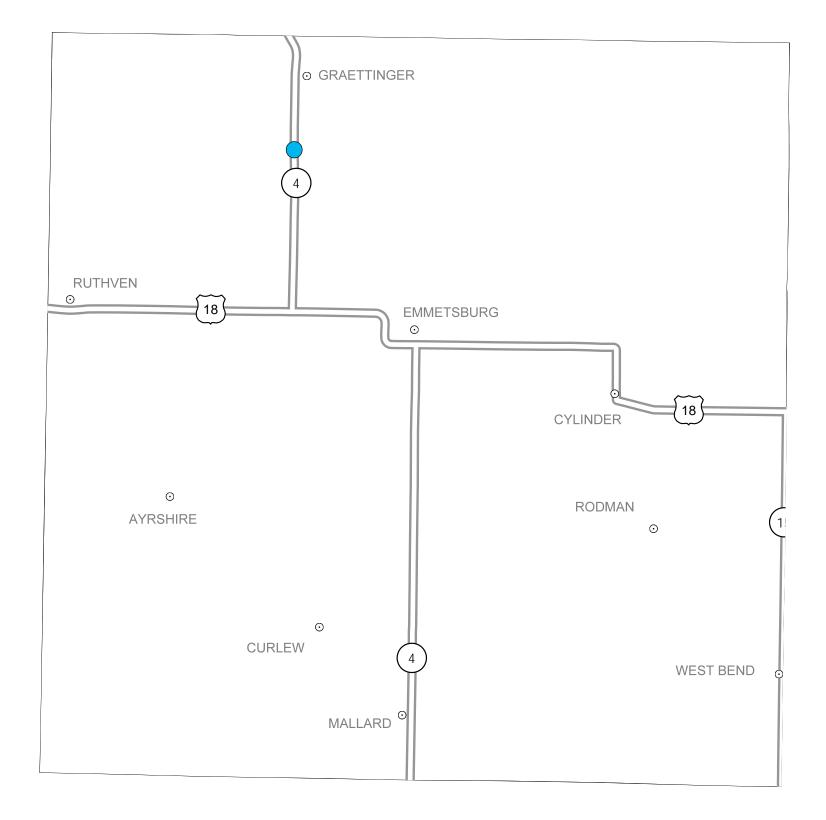
• Only the 2017 year of multiyear projects are shown.

• Most safety and noninterstate pavement resurfacing projects are identified for only the first year. Therefore, few projects of that type are shown for years 2018 through 2021.

- Map is subject to change and is not to scale.
- For more information, see

### District 3 2017-2021 Iowa Highway Program Palo Alto County

(as approved by the Iowa Transportation Commission June 14, 2016)



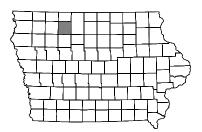
STATE HIGHWAY MAP Prepared by

In Cooperation With United States Department of Transportation

Structure		Highway
•	2017	_
$\bigcirc$	2018	
	2019	
$\bigcirc$	2020	
	2021	



Tony Lazarowicz District 3 Engineer 2800 Gordon Drive P.O. Box 987 Sioux City, Iowa 51102 712-276-1451 tony.lazarowicz@iowadot.us



### Notes:

• Does not include minor right of way, erosion control, patching, bridge washing or other minor projects.

• Only the 2017 year of multiyear projects are shown.

• Most safety and noninterstate pavement resurfacing projects are identified for only the first year. Therefore, few projects of that type are shown for years 2018 through 2021.

- Map is subject to change and is not to scale.
- For more information, see


## District 3 2017-2021 Iowa Highway Program Plymouth County

(as approved by the Iowa Transportation Commission June 14, 2016)



STATE HIGHWAY MAP Prepared by

In Cooperation With United States Department of Transportation



Tony Lazarowicz District 3 Engineer 2800 Gordon Drive P.O. Box 987 Sioux City, Iowa 51102 712-276-1451 tony.lazarowicz@iowadot.us



### Notes:

• Does not include minor right of way, erosion control, patching, bridge washing or other minor projects.

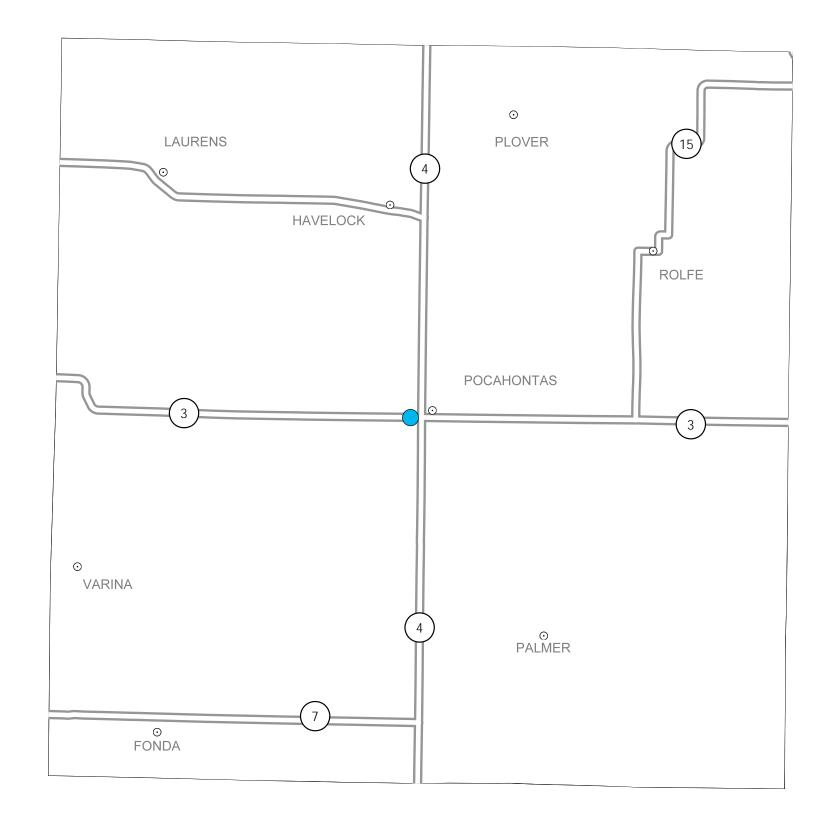
• Only the 2017 year of multiyear projects are shown.

• Most safety and noninterstate pavement resurfacing projects are identified for only the first year. Therefore, few projects of that type are shown for years 2018 through 2021.

- Map is subject to change and is not to scale.
- For more information, see

## District 3 2017-2021 Iowa Highway Program Pocahontas County

(as approved by the Iowa Transportation Commission June 14, 2016)



STATE HIGHWAY MAP Prepared by

In Cooperation With United States Department of Transportation

Structure		Highway
•	2017	
$\bigcirc$	2018	
	2019	
$\bigcirc$	2020	
	2021	



Tony Lazarowicz District 3 Engineer 2800 Gordon Drive P.O. Box 987 Sioux City, Iowa 51102 712-276-1451 tony.lazarowicz@iowadot.us



### Notes:

• Does not include minor right of way, erosion control, patching, bridge washing or other minor projects.

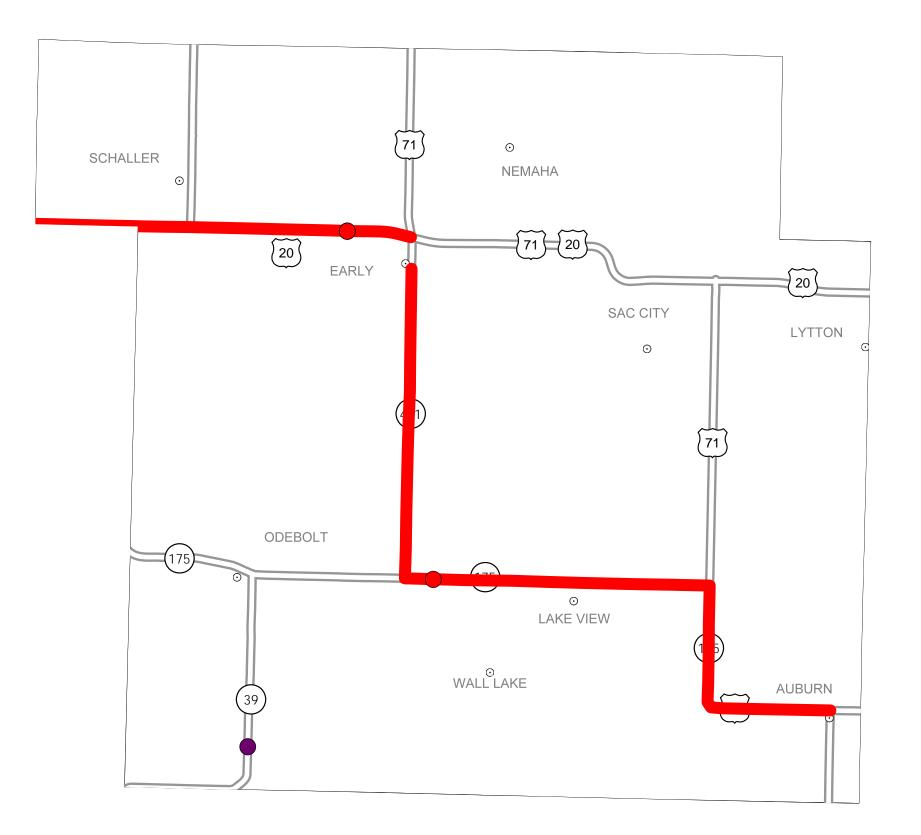
• Only the 2017 year of multiyear projects are shown.

• Most safety and noninterstate pavement resurfacing projects are identified for only the first year. Therefore, few projects of that type are shown for years 2018 through 2021.

- Map is subject to change and is not to scale.
- For more information, see


## District 3 2017-2021 Iowa Highway Program Sac County

(as approved by the Iowa Transportation Commission June 14, 2016)



STATE HIGHWAY MAP Prepared by

In Cooperation With United States Department of Transportation



Tony Lazarowicz District 3 Engineer 2800 Gordon Drive P.O. Box 987 Sioux City, Iowa 51102 712-276-1451 tony.lazarowicz@iowadot.us



### Notes:

• Does not include minor right of way, erosion control, patching, bridge washing or other minor projects.

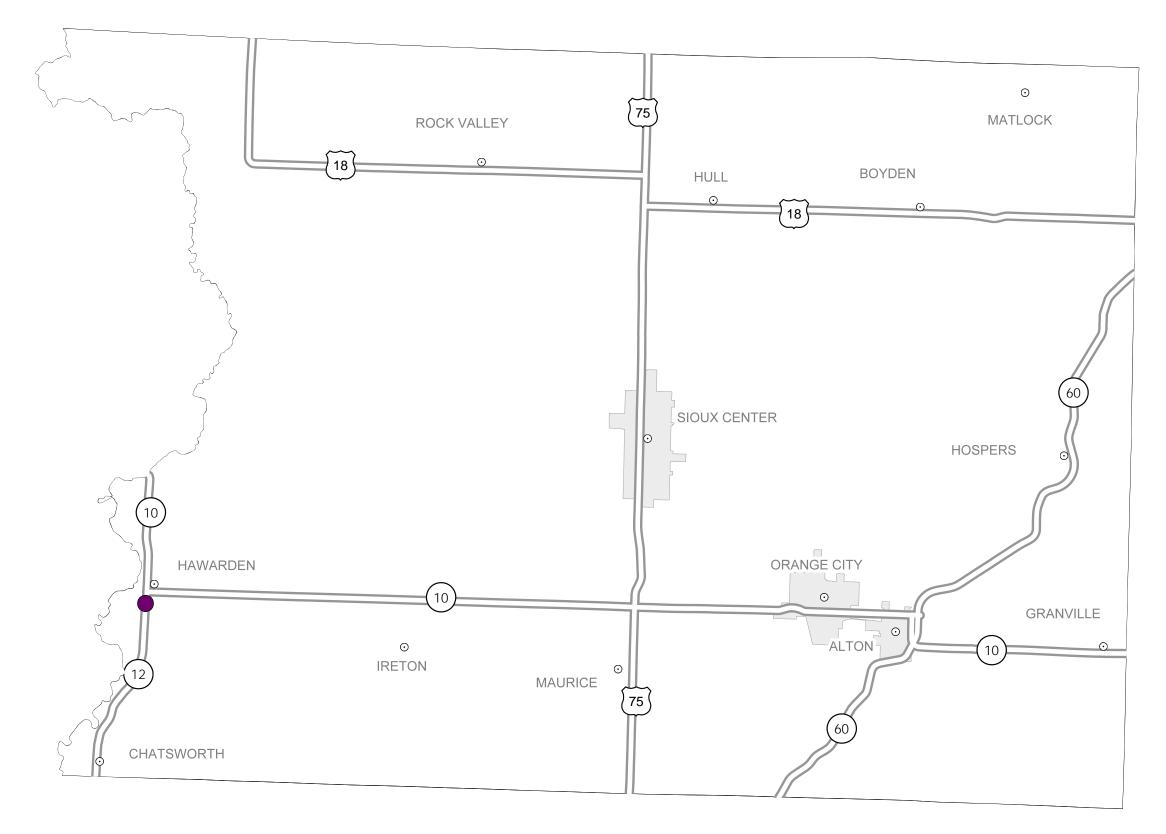
• Only the 2017 year of multiyear projects are shown.

• Most safety and noninterstate pavement resurfacing projects are identified for only the first year. Therefore, few projects of that type are shown for years 2018 through 2021.

- Map is subject to change and is not to scale.
- For more information, see


## District 3 2017-2021 Iowa Highway Program Sioux County

(as approved by the Iowa Transportation Commission June 14, 2016)



STATE HIGHWAY MAP Prepared by

In Cooperation With United States Department of Transportation



Tony Lazarowicz District 3 Engineer 2800 Gordon Drive P.O. Box 987 Sioux City, Iowa 51102 712-276-1451 tony.lazarowicz@iowadot.us



### Notes:

• Does not include minor right of way, erosion control, patching, bridge washing or other minor projects.

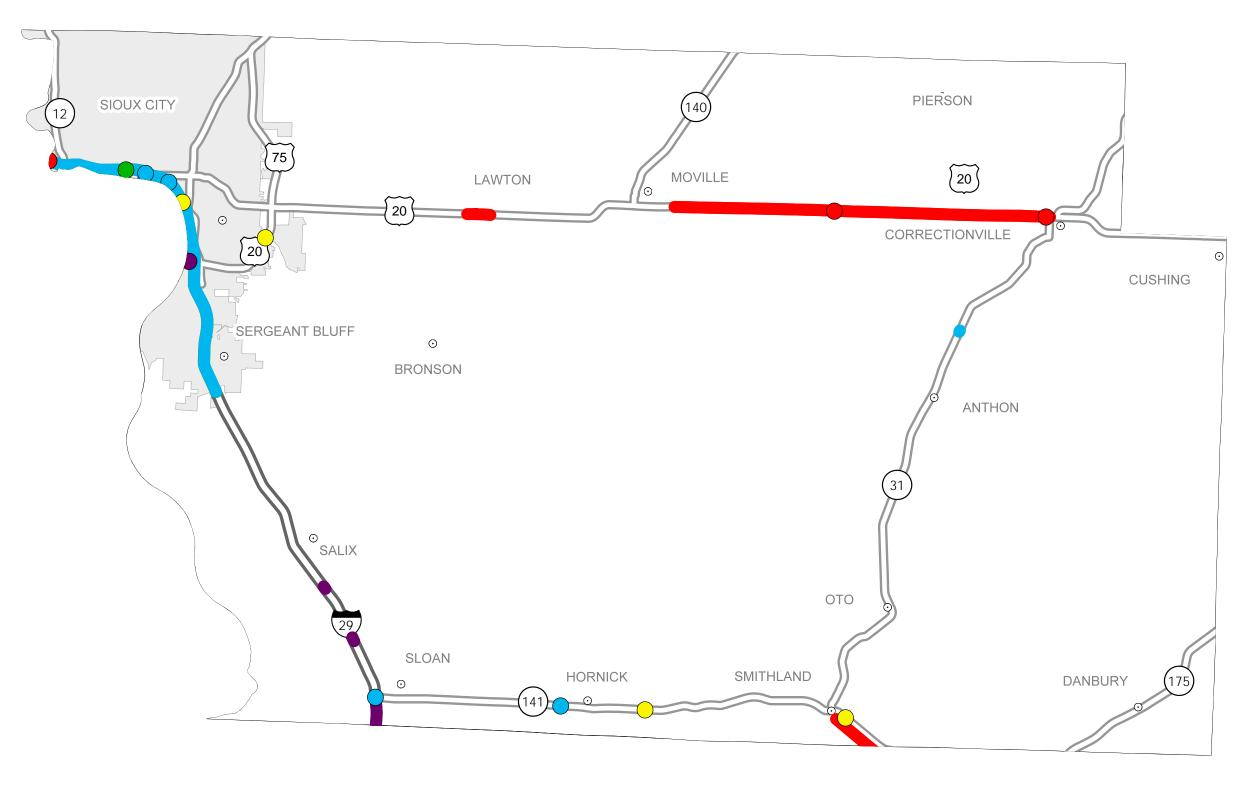
• Only the 2017 year of multiyear projects are shown.

• Most safety and noninterstate pavement resurfacing projects are identified for only the first year. Therefore, few projects of that type are shown for years 2018 through 2021.

- Map is subject to change and is not to scale.
- For more information, see

## District 3 2017-2021 Iowa Highway Program Woodbury County

(as approved by the Iowa Transportation Commission June 14, 2016)



STATE HIGHWAY MAP Prepared by

In Cooperation With United States Department of Transportation

Structure		Highway
•	2017	
ightarrow	2018	
	2019	
$\bigcirc$	2020	
	2021	



Tony Lazarowicz District 3 Engineer 2800 Gordon Drive P.O. Box 987 Sioux City, Iowa 51102 712-276-1451 tony.lazarowicz@iowadot.us



#### Notes:

• Does not include minor right of way, erosion control, patching, bridge washing or other minor projects.

• Only the 2017 year of multiyear projects are shown.

• Most safety and noninterstate pavement resurfacing projects are identified for only the first year. Therefore, few projects of that type are shown for years 2018 through 2021.

- Map is subject to change and is not to scale.
- For more information, see